

Enrich and Maintain Structures Data (Building Footprints) in Lane County

Lane Council of Governments

Who we are



LANE COUNCIL

of GOVERNMENTS Oregon

Chrissy Barrows
Senior GIS
Address and Structure Coordinator

Nick Seigal
Principal GIS
Land Use Modeling

Jacob Blair Principal GIS

Data Architect

Member's of FIT for Address/Building - Land Use Land Cover And Next Gen911 TAC - OGIC TAC

Enrich and Maintain

An integrated, authoritative regional structure dataset with critical attributes

Task 1: Spatial preparations for attribute linking

Address / Structure / Taxlot relationship

Task 2: Enriching data attributes

enhances the value and usability of the structures data.

Task 3: Documentation

process documentation and maintenance plan

Previous accomplishments and ongoing progress

Phase 1

- Base Feature Class Developed
- Regionally available and editable by selected users
- ✓ March 31st, 2020

Phase 2

- Prepare for data linking Address/Structure/Taxlot relationships
- Schema Integrated and Data model finished
- Data linked
- Maintenance taking place
 - ✓ Completed May 2023 with help from Framework Funding

Why?

Expected benefits

- Post disaster damage assessment
- Emergency response
- Assessment and taxation
- Risk analysis
- Fire and life safety and urban planning
- Land use planning
- Transportation planning and modeling

Oregon Framework

- Correctional facilities
- Emergency facilities
- Health care facilities
- Public building footprints
- Public safety station locations
- Schools
- Stadiums

Stakeholders: OGIC, City of Eugene, City of Springfield, Lane County, EWEB, LCOG members, RLID subscribers

Task 1 Vertical Integration Parcel — Structure — Address Spatial preparation for attribute linking



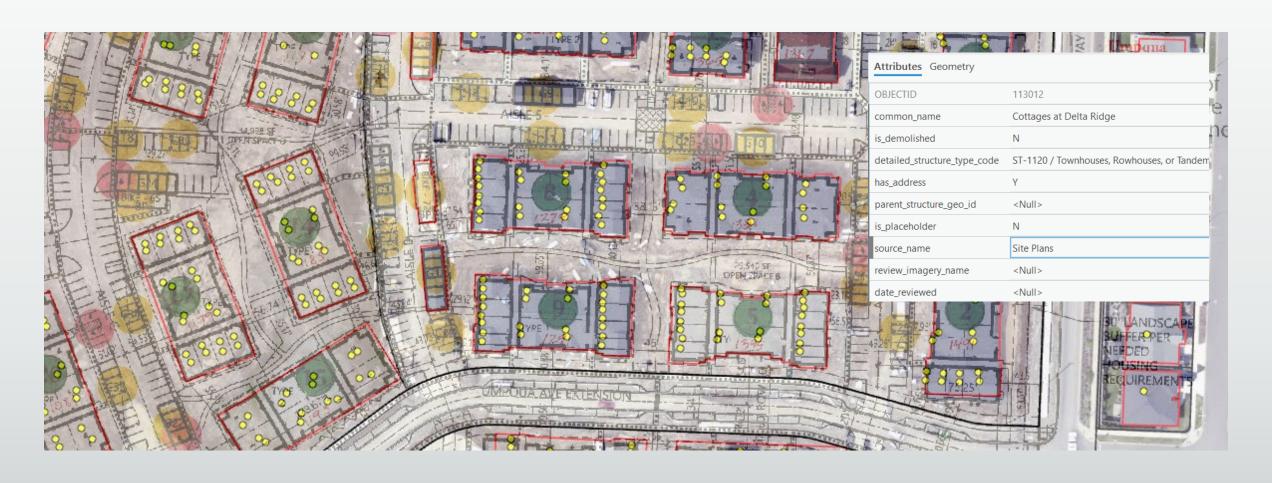




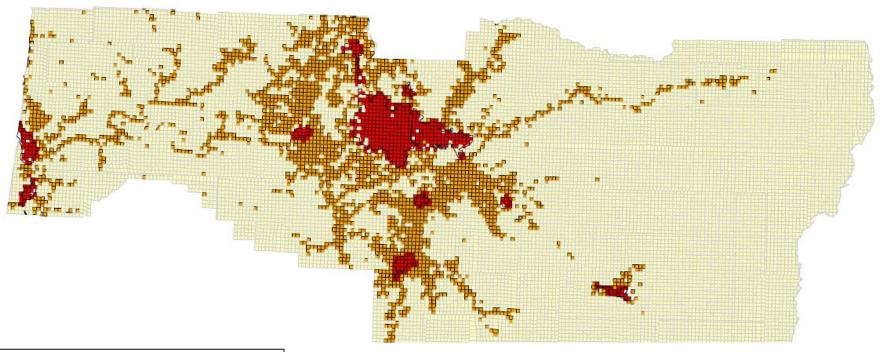
Placeholder features created as building permits are finalized and address placed

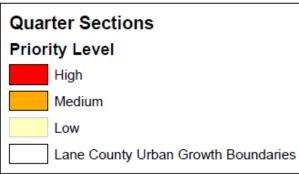


Site plans georeferenced for address placement and buildings digitized



Methodology Editing Priority Levels



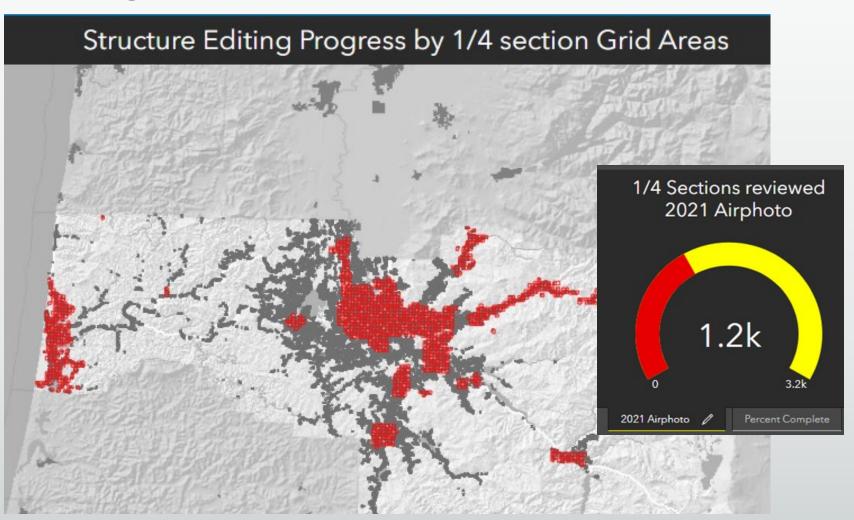


High Priority: 1/4 sections that contain addresses without a structure and intersect or are within a UGB

Medium Priority: Quarter sections that contain addresses without a structure and are **not within** or intersecting a UGB

Low: All remaining ¼ sections

Progress Tracking Dashboard Imagery acquisition cycle every 2 years



Task 2: Enriching Data Attributes

Editor or System derived

- Core Attributes
- Classification Attributes
- Maintenance Attributes

Needs Research

- # of floors
- Height
- Occupancy Load

ETL derived

- Editor Tracking
- Address Attributes
- Assessor Attributes
- Education Attributes
- Natural Attributes
- Planning and Development Attributes
- Political Attributes
- Public Safety Attributes
- Geometry Attributes
- Related datasets

Core attributes		
tructure_geo_id	Structure geospatial source ID.	Auto-assignment - nightly
urisdiction ID} / eug_id	Identifier for jurisdiction use.	Editors
ommon_name	Name in common use for structure.	Editors
arent_structure_geo_id	Foreign key relating structure to Structure for structure considered the "parent" of the structure. Comm	Editors
Classification attributes		
etailed structure use code	Coding for detailed structure use.	Editors
s_city_landmark	Indicator of whether structure is a city landmark.	Editors - via Structure_Historic_Designation FC
ity landmark name	Name for structure used in the city landmark inventory.	Editors - via Structure Historic Designation FC
istoric register number	Reference number for structure in the National Register of Historic Places (NRHP).	Editors - via Structure Historic Designation FC
istoric register name	Name for structure used in the National Register of Historic Places (NRHP).	Editors - via Structure Historic Designation FC
Maintenance attributes		
ate created	Timestamp for when structure feature was created.	System - editor tracking
reator	Name or ID of editor that created structure feature.	System - editor tracking
ate last updated	Timestamp for when structure feature was last updated.	System - editor tracking
ast updater	Name or ID of editor that performed last feature update.	System - editor tracking
ource name	Address Maintenance, Building Permits, Site Plans, Airphoto 2021 3 in, Airphoto 2020 9in, Airphoto 202	
eview imagery name	Airphoto 2021 3 in, Airphoto 2021 9in, Airphoto 2020 30cm	Editors
		Editors
late_reviewed	Date reviewed not edited per 1/4 section grid maintenance plan	=
ditor_comments	Noteworthy details about the structure free form	Editors
Audress attributes	b. P. A. C. A.	Editor defeate DO
as_address	Indicator of whether structure has an address or not.	Editors - default = 'Y'
ddress_count	Number of addresses located within the structure.	ETL
ddress(es)	1:M - See Address.structure_geo_id.	n/a
Assessor attributes		
roperty_maptaxlot_hash	Identifier for property (RLIDv2 concept) the structure lies within.	ETL
axlot(s)	M:N - See Taxlot_Structure_Xref.	n/a
ccount_extension(s)	M:N - See Account_Extension_Structure_Xref.	n/a
mprovement_count	Number of improvements associated with the structure.	
ldest_year_built	Oldest year an improved part of the structure was recorded as built.	ETL
atest year built	Latest year an improved part of the structure was recorded as built.	ETL
ldest_effective_year_built	Oldest year an improved part of the structure was assessed as effectively built based on quality and co	ETL
atest effective year built	Latest year an improved part of the structure was assessed as effectively built based on quality and co	
otal true tax value	Total true tax value for all improvements associated with the structure.	ETL
otal finished area sqft	Total finished area for all improvement floors associated with the structure, in square feet.	ETL
naximum_floor_count	Count of the maximum number of floors listed for all improvements associated with the structure, in squ	
ducation attributes		
chool district code	State ID code for school district structure lies the most within.	ETL
chool(s)	M:N - See Structure School Xref.	ETL
latural attributes	IN.14 - OCC ORBORATO_CONDUL_ARGI.	
ood hazard area id	Flood hazard area the structure lies most within.	FTI
	FEMA flood insurance rate map (FIRM) number for FIRM structure lies most within.	ETL
ood insurance rate map number	FEMA HOOD INSURANCE FALE MAP (FIRM) NUMBER OF FIRM STRICTURE HES MOST WITHIN.	EIL
	FIDS code for current Conque block structure lies the most within	ETL
ensus_block_fips_code	FIPS code for current Census block structure lies the most within.	
nterprise_zone_code	Code for state enterprise zone the structure lies the most within.	ETL
narket_area_name	Real estate market area the structure lies most within.	ETL
rban growth boundary code	City code for the urban growth boundary (UGB) the structure lies the most within.	ETL
rban_reserve_code	City code for the urban reserve the structure lies the most within.	ETL
olitical attributes		
ncorporated_city_code	Code for city the structure lies the most within.	ETL
ull_city_annexation	Unique string for city annexation the structure lies the most within.	ETL
Public safety attributes		
ull_emergency_service	Unique string for full emergency service (e911 emergency service number (ESN), ambulance service a	
as_fire_protection	Indicator of whether emergency service for structure includes fire protection.	ETL
Geometry attributes		
s_placeholder	Indicator that the geometry is a placeholder shape on the structure's location, and not a true representation	
demolished		Editors - default = 'N'
ongitude_center	Degree of longitude for the central point of the geometry, as converted from the geometry's spatial refe	
atitude_center	Degree of latitude for the central point of the geometry, as converted from the geometry's spatial refere	
naximum_height_sqft	Maximum height of structure, in square feet.	Undetermined
naximum_elevation_sqft	Maximum elevation of structure, in square feet.	Undetermined
ninimum elevation sqft	Minimum elevation of structure, in square feet.	Undetermined
Shape	Polygon-geometry of structure.	Editors
Shape.StArea() / area_sqft	Area in square feet of the geometry.	System - derived
Shape.STLength() / perimeter_sqft	Length in feet around the perimeter of the geometry, including internal perimeters.	System - derived
leeds more research	, , , , , , , , , , , , , , , , , , , ,	
oors above		
oors below		
Occ load		
Building/Construction type		
Bldg_stat		
Bldg_stat Dwner Name Related datasets/attributes		
Bldg_stat Dwner Name Related datasets/attributes kddress.structure_geo_id	Geospatial source ID for structure address is located within.	ETL
Bldg_stat Dwner Name Related datasets/attributes ddress.structure_geo_id Account Extension Structure Xref	Geospatial source ID for structure address is located within. Cross-reference of related tax account extension & structure (extension is grouping of improvements).	ETL
Bldg_stat Dwner Name Related datasets/attributes kddress.structure_geo_id		

Structure Type

- 1 Residential
- 2 Mixed-Use
- 3 Infrastructure
- 4 Trade
- 5 Industrial
- 6- Services
- 7 Recreation
- 8 Resource Management
- 9 Other

```
ST-1110 Single-Unit Residential Building
ST-1115 Cottage in Cluster
ST-1120 Townhouses, Rowhouses, or Tandem Duplex Residential
Building
ST-1130 Manufactured Residential Building
ST-1135 Mobile Residential Building
ST-1220 Duplex Residential Building
ST-1230 Triplex Residential Building
ST-1240 Quadplex Residential Building
ST-1310 Multi-Unit Apartment Building
ST-1320 Multi-Unit Condominium Building
ST-1810 Residence Hall or Dormitory Quarters
ST-1820 Assisted Living Residential Quarters
ST-1830 Boarding, Rooming, or Fraternal Housing Quarters
ST-1840 Religious Housing Quarters
ST-1850 Government Housing Quarters
ST-1860 Shelter or Other Transitional Housing Quarters
ST-1910 Nondwelling Accessory Structure
```

Quality Control

Issues Feature Class

- Used by the structure editors
- Nightly procedure
- Priority level assignments flag issues needing immediate attention and that may not integrate into our RLID (Regional Land Information Database)

Structure_Account_Extension_Point Feature Class

- Represents a relationship between a tax account extension and structure. Resolves the many-to-many relationship between their respective tables (Account_Extension & Structure).
- We can use this to identify areas where automation fails to collect complicated details of many to one relationships and a manual review should be done.
- An account extension is a collection of (likely) related improvements covered by a tax account.
- Most relationships between structures and account extensions are created by a mix of simple auto-assignment, manual application, and some quality control analysis. This is not perfect, nor is the relationship between structures and account extensions always straightforward.

Use cases

Holiday Farm Fire



- Difficult to locate a property that is gone
- ATC-45 Damage Assessment Forms FEMA.
 Land Management Department inspections were based on buildings and had questions about Number of stories, Occupancy Type and Building type.

Flood studies



Earthquake loss estimates



City of Eugene

991 dispatchers and PSAP mapbooks



Planning and Development

Track structure information over time

Eugene Water and Electric Board

Prioritizing emergency incidents



Conclusion

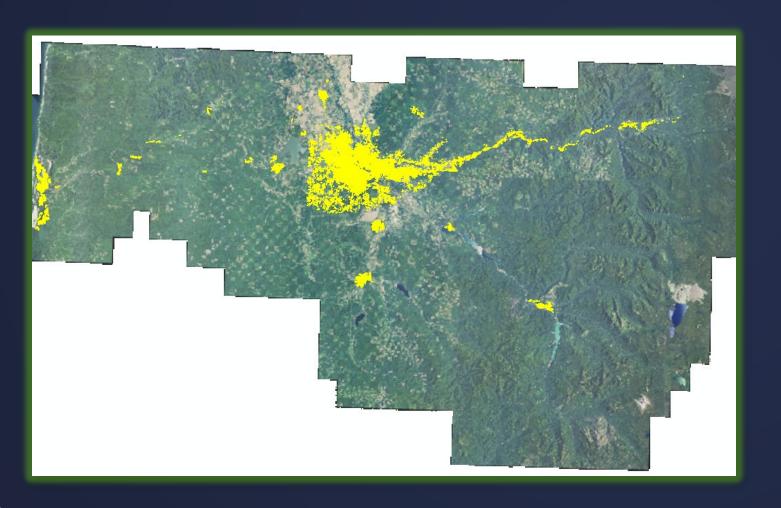
<u>Outcome</u>

- Structure polygon Improvements from this funding cycle include
 - 31% more polygons captured local vs state (199k vs. 151k)
 - Addresses that were not contained within a structure improved from 32k to 7k
- Attributed dataset that is being maintained daily
- Current data for inclusion to the statewide dataset at frequent intervals
 - ArcGIS online collaboration?
 - Data Stewardship?

Ongoing Communication

- Methodology/maintenance plans can be a model for other local governments
- Communication regarding the Draft Data Standard
- Regular FIT meetings

Discussion



Contact

Chrissy Barrows
LCOG GIS
Address and Structure Coordinator
cbarrrows@lcog.org
541-206-8891