Oregon Recreation Data and Trail Data Standards

Update from the Recreation Data Workgroup

Presented by
Brady Callahan
Oregon Parks and Recreation Department







Oregon Framework Forum Fall 2023





Recreation Framework Data Elements

Recreation Data Standard Focus

Trail Data
Standard Focus

	Framework Element	Framework Theme
٢	State park boundaries	Admin Boundaries
	National memorials,	Admin Boundaries
	parks,	
	scenic areas	
	Recreation sites	Land Use/Land Cover
L	Monuments/Icons	Preparedness
	Trails	Transportation

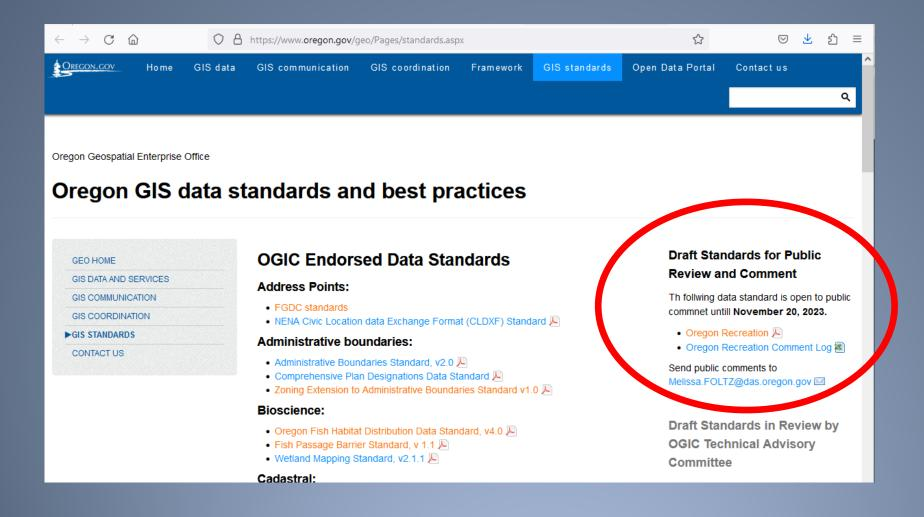
FGDC



1		
Existing Data/Standards Review	Recreation.gov	Metro
	PAD-US	Benton County
	Oregon SCORP	City of Corvallis
	USFS	National Parks and Recreation Association
	BLM	Oregon State Parks
	NPS	Oregon Department of Forestry
	OSU	Oregon State Marine Board

Bend Parks and Rec

Recreation Data Standard – Draft Released



Recreation Data Standard

Outdoor Facilities vs Activities













• Facilities: boat ramp, playground, interpretive display









- Activities: fishing, paddling, dog walking, bird watching
- Recreational activities occur on/at a facility
- Facilities have physical characteristics, location, dimensions

Recreation Data Standard Hierarchy

Features are meant to include spaces and infrastructure that intentionally support current and future outdoor recreational activities



Park, Historic Area, Forest, Recreation Area, Natural Area, Wildlife Area, School

Polygon

Campground, Trailhead, Boating Facility, Day Use Area, Recreation Site, Historic Site

Point [Polygon optional]







Campsite, Parking, Boat Ramp, Picnic Shelter, Diamond Field, Playground, Restroom, Pool















Trail Data Standard







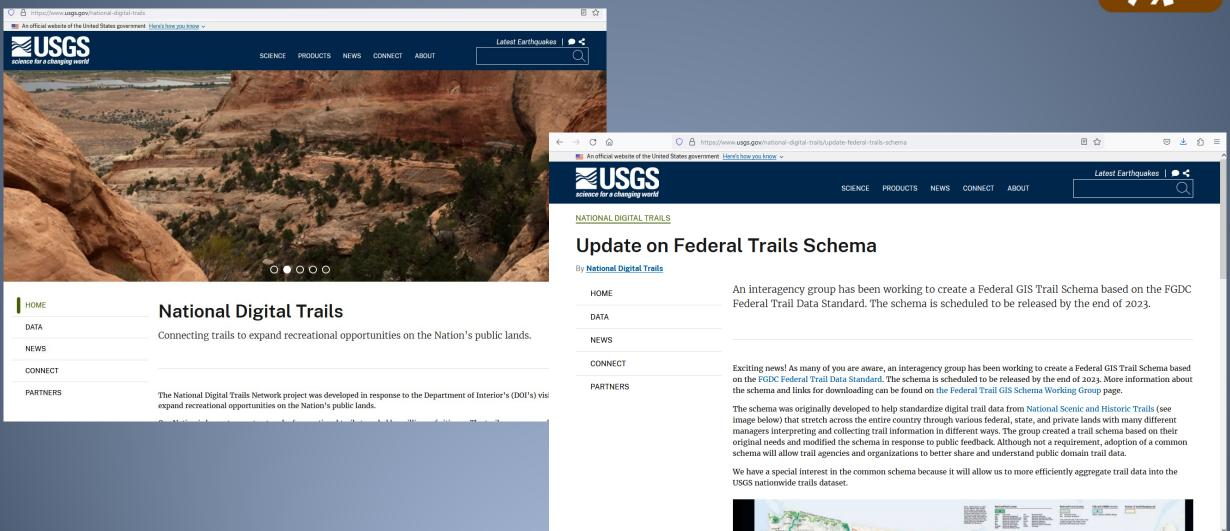






Trail Data Standard FGDC 2011 Adopted/ Federal Trail GIS Schema (FTGS) 2021





Trail Data Standard FGDC 2011 Adopted/ Federal Trail GIS Schema (FTGS) 2021



Core Attributes

Naming

Descriptors

Admin/Mgt

Feature level metadata

Attributes Trail Name Trail Alternative Name Map Label Trail Number Trail Type Trail Surface Trail Class Trail Use Type of Route Primary Trail Maintainer Administrative Organization Managing Organization **Agency Data Source Edit Date** Map Method XY Accuracy Notes

Terra, Snow, Water

Asphalt, compacted soil, native material, etc.

Minimally Developed, Moderate, Highly, Fully

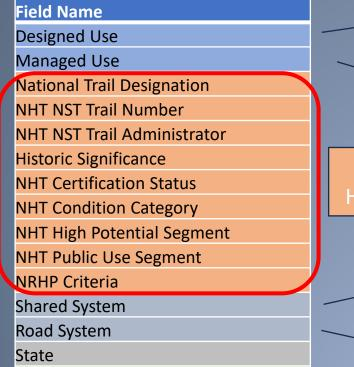
*Hierarchical, multi value, delimited

Road, Trail, Road/Trail

Trail Data Standard FGDC 2011 Adopted/ Federal Trail GIS Schema (FTGS) 2021



Core Extended Attributes



YYYYMMDD Imported

Feature ID

Hiker/ped, Bicycle, ATV, Cross Country Ski, E Bike, Pack and Saddle, etc.

Multi value, delimited, from [Designed Use] list

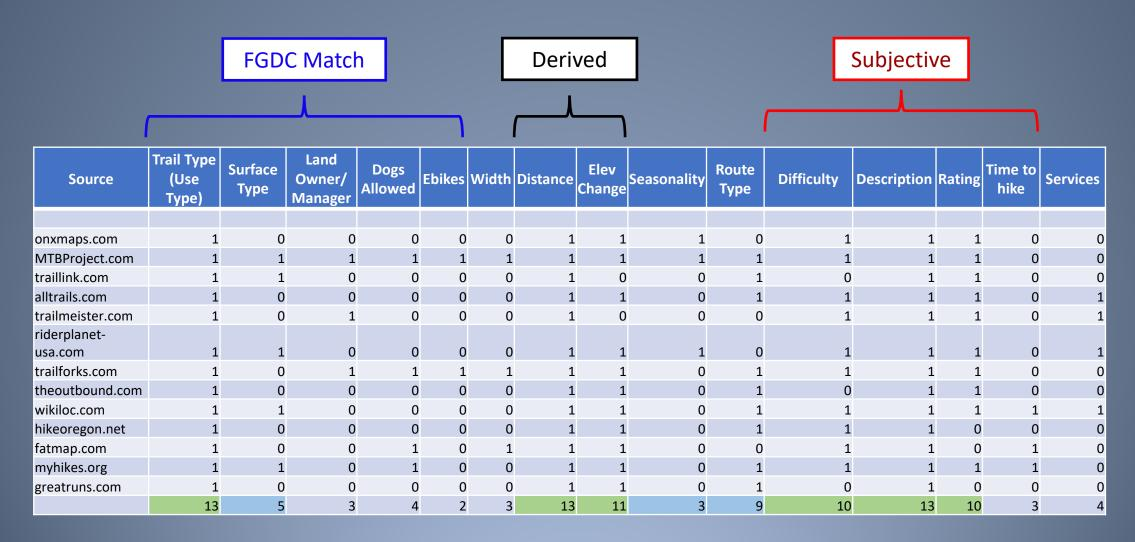
*National Historic Trails

Road, Snow Trail, Terra Trail, Water Trail

BLM Road, US Highway, FS Road, State Highway, Local, etc.

Trail Data Standard Trail User Community Website Attributes



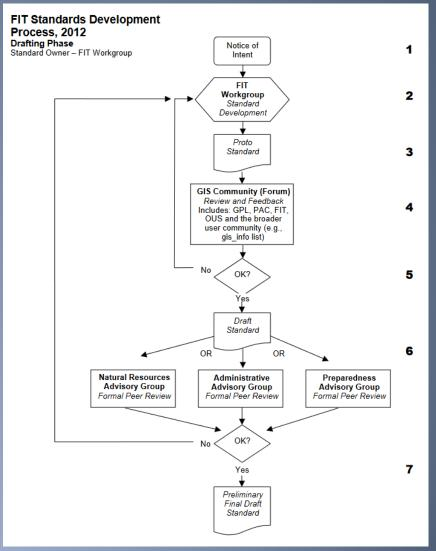


Trail Data Standard Next Steps



Workgroup

- Expansion with additional recreational trail providers
- Complete evaluation of Federal Trail GIS Schema
 - Specific attention to:
 - *Trail Class
 - *Trail Use
 - *Designed Use
 - *Managed Use
- Proto standard development



Questions?



Contact me: Brady.Callahan@oprd.oregon.gov