Oregon GEOHub:

General Overview and Function

Willow Crum, GIS Analyst

Oregon Geospatial Enterprise Operations

Emergency Management GIS Interest Group (EMGIG) and Preparedness Framework Implementation Team (PrepFIT) Meeting

November 19, 2024





Overview

- ► GEOHub Introduction
- ► Framework Program
- ▶ Data Submission Process
- ► Current and Future Considerations
- ► GEOHub Tour



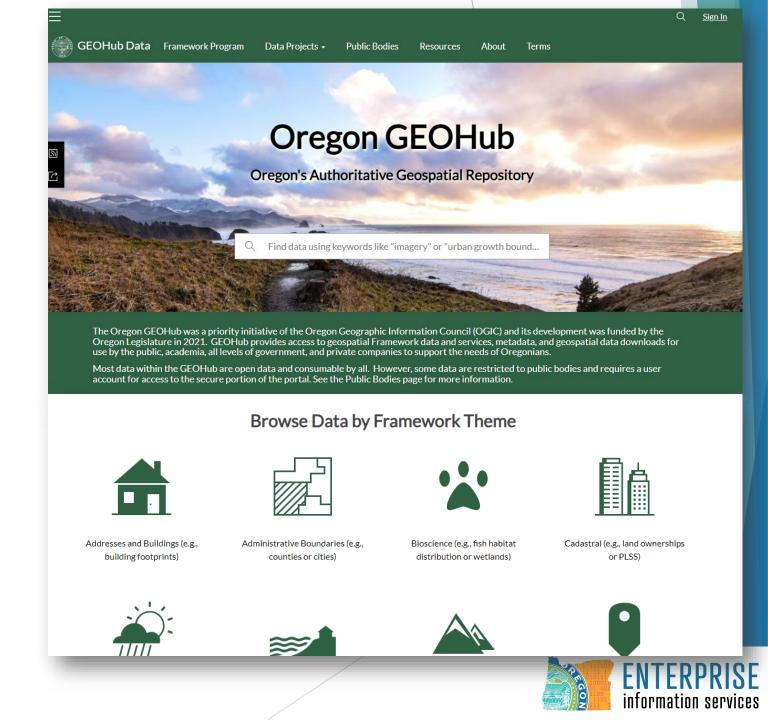
GEOHub Overview



What is GEOHub?

geohub.oregon.gov

- One-stop hub for geospatial data and resources
- Public-Facing Hub Initiative
- Secure login for public bodies to access restricted data
- Location for Statewide Projects or Initiatives



What's Been Going On?

Initial launch of GEOHub

Launched
June 30, 2023

TransitionJuly '23-June '24

Transition period to populate GEOHub and to deprecate SDL

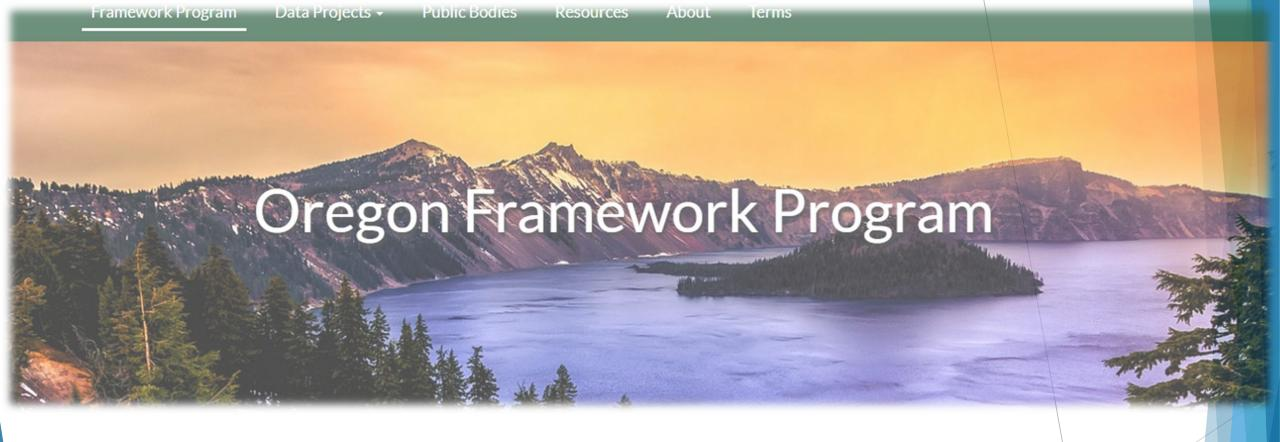
Keep data current with updates and additions

Operations and Maintenance July 2024+



Framework Program





- Consists of 16 different data themes
- Works to create and maintain authoritative geospatial data
- Helps reduce data duplication and provides single source for authoritative data
- > Relies on volunteers to create, steward and compile data
- Maintains a data inventory with 168 data elements currently published



Data Submission



Submitting Framework Data



Complete Metadata and Tags Publish Data and Metadata

Configure Settings Complete Data Readiness Form

Data submission formats:

- Feature Service preferred
- Zipped File Geodatabase accepted







- Complete Metadata and Tags
- Publish Data and Metadata
- Configure Settings

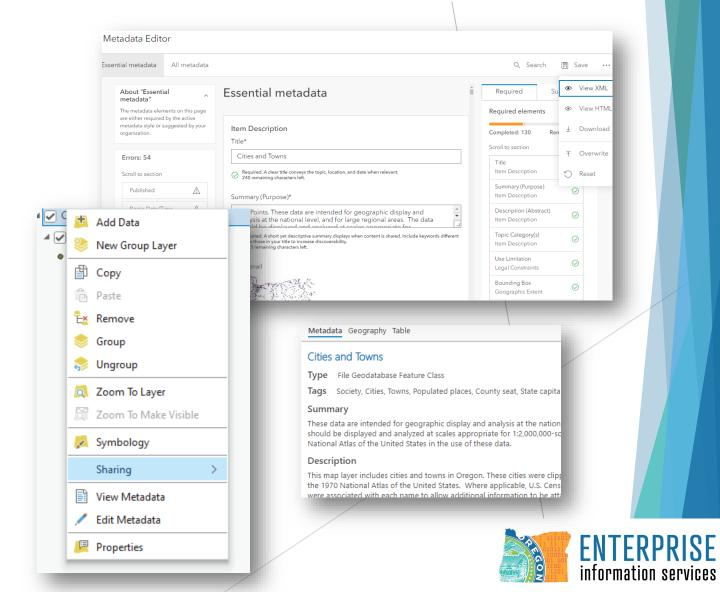
Complete Data Readiness Form

1. Complete Metadata and Tags:

- Create/update at the data source
- Oregon Metadata Standard

2. Publish Data and Metadata:

- Consider end-user
- Register feature services individually











Submitting Framework Data

Metadata and

and Metadata

Settings

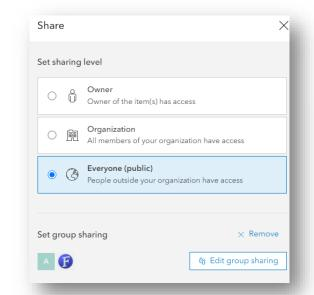
Readiness Form

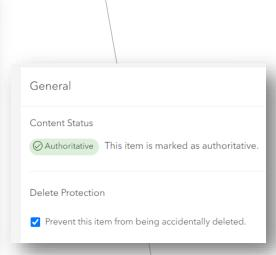
3. Configure Settings:

- Sharing level
- **Authoritative**
- Export Data/Edit Tracking

4. Complete the Data Readiness Form:

Notifies DAS GEO for GEOHub





Contributing Data

If you have authoritative data for Oregon and are interested in contributing data to the Oregon GEOHub, we would love to hear from you! GEOHub contains the most commonly used statewide geospatial datasets that are considered the "best available" and needed for government purposes. The majority of data shared through GEOHub is provided by Public Bodies" in the state. These data providers coordinate with the Geospatial Enterprise Office (GEO) and submit data for QA/QC and publishing/service registration.

If you would like to contribute geospatial data to GEOHub, please read the Terms of Use and complete the Data Readiness Form below.



Data Readiness Form





Current and Future Considerations



Room for Knowledge and Growth

- Help and How-To Documentation
 - Publishing
 - Metadata
 - General Education

- Data Accuracy Confidence
 - Best Available
 - Current
 - Authoritative

- Accessibility
 - Tagging
 - Categories
 - Federation



GEOHub Tour

Contact: gis.info@das.oregon.gov

